## Incident Management - ERP



#### **Emergency Response Plan**

- Ask if event medic or emergency services already notified
- Call 999 if life is in danger and if services not already on way
- Call event medic with location (CP or W3W and nature of incident)
- Stabalise situation if possible whilst waiting for assistance to arrive
- Notify event control

#### Kit / Team Other

- Any kit issues that can not be resolved locally please call event control
- Any team issues that can not be resolved locally please call event control

#### **Medical - Non Emergency**

- Call event medic with location (CP or W3W and nature of incident
- Follow event medics guidance
- If unable to get hold of event medic, use a qualified first aider to administer care
- The event medic may be happy for you to do this in any case depending on the nature of the incident
- Notify event control

#### **DNF / Evacuation**

- Call event control to co-ordinate evacuation of paddlers and kit
- Teams must have a minimum or 3 paddlers in to continue

### **Schedule**

#### **Thursday 20th**

- 4:00pm Basecamp opens (NOT BEFORE)
- Pitch your tent / park your camper (no electric hook ups provided)
- 7:00pm 9:00pm Visit registration and collect wristband, GPS tracker & route cards
- Prep your gear ready for tomorrow / label any gear to be returned from the start line by our transport
- **6:00pm 10:00pm** Food stands (pizza, gyros & loaded fries)
- Site closes midnight, if you are going to be late arriving please let us know on 0800 140 4624

#### Saturday 22nd

- **6:00am 7:30am** Breakfast
- 8:00am Paddler update briefing
- 8:10am 9:40am Staggered start (first in last out)
- **3:00pm 5:30pm** Transport back to Basecamp
- 7:00pm 12:00am Dinner and Finishers Party

#### Friday 21st

- 5:00am 6:00am Group A breakfast
- **6:00am 7:00am** Group B breakfast
- 6:30am Group A buses leave for start line
- 7:30am Group B buses leave for start line
- 7:30am 8:00am Group A board and kit preparation
- 8:00am 9:00am Group A staggered start
- 8:30am 9:00am Group B board and kit preparation
- 9:00am 10:00am Group B staggered start
- **6:00pm 8:30pm -** Evening Meal

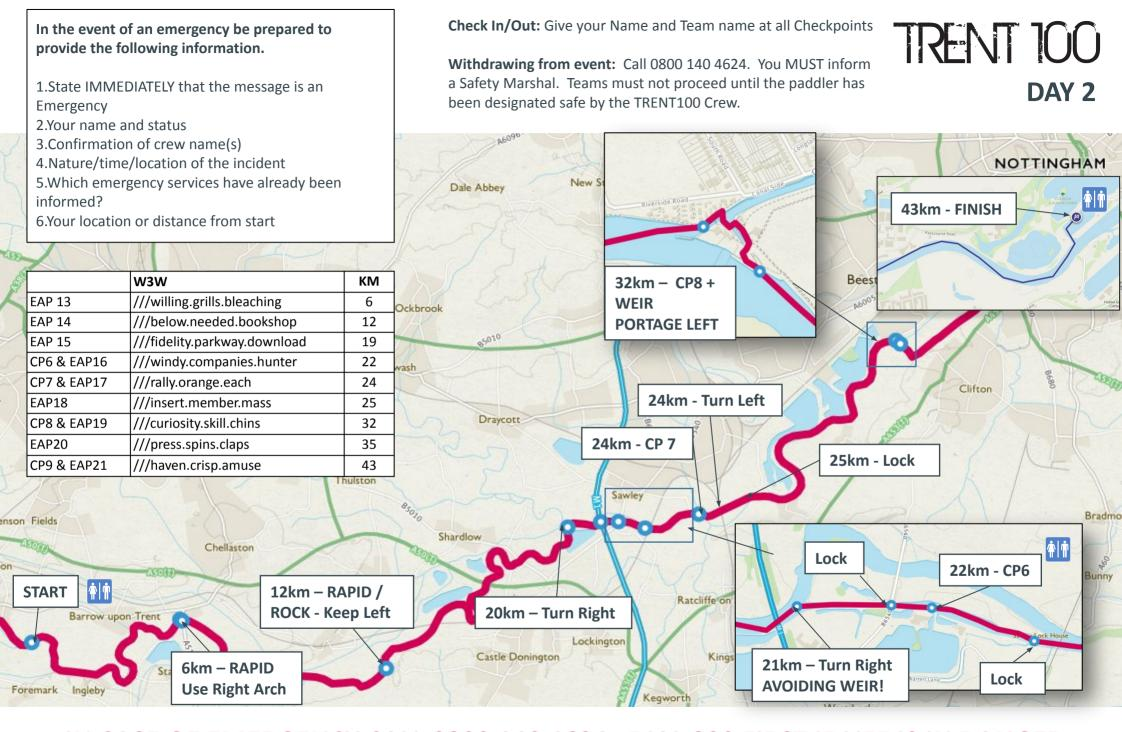
#### **Sunday 23rd**

- 9:00am 10:30am Breakfast
- 11:45am Event Close, until next time!



		W3W	км			TD	NIT	100
	EAP 1	///asterisk.cuter.scarcely	5	<b>PFD</b> : Must be wo	•			
	HAZARD	///jumped.zips.club	7		water until the storm passe	es .		
		///visions.angel.songbird	13		ase clean hands before eati	ng		DAY 1
	EAP 3	///bead.loafing.eventful	14		right			
	CP2 & EAP4	///formless.elephant.matchbox	19					
		///tables.layover.upsetting	27					
	EAP 6	///outgrown.require.torso	35				_	* * * * * * * * * * * * * * * * * * * *
10111	EAP 7	///yard.script.bumpy	39	43.5km		53km – Island (River Right)	57km	1 – CP5
7/2 V	EAP8	///both.shorts.souk	43	TURN LEFT	Tutbo	45132	Willington	Barro
	CP4B & EAP9	///groups.flute.fills	44	than	Hotel	Egginton Egginton		
n	EAP 10	///swift.dive.pitch	48	DEAD DICHT	Hanbur Istreet	n on Dove	3	
	EAP 11	///awards.adopts.blatantly	52	46.50				Foremark Ingle
	CP5 & EAP12	///limitless.extend.earlobe	57	WIER PORTAGE	The Riverside Centre	Stretton	3km – BE	AR RIGHT
S	TART OF THE HAYWOOD	Abbots B Admaston  Blithb  3  13km - CP 1	19	TURN LEFT (under bridge)  9km - CP 2  Hadley End	Tatenhill  Dunstall  On-under-Needwood	Upon Trent  47km - TU  Stanton Stanton	1	(310
		Brereton As <sub>J3</sub> Armitage	Handsa	7	28km – Isl (River Left	caldwell caldwell	Short Heath	

IN CASE OF EMERGENCY CALL 0800 140 4624 DIAL 999 FIRST IF LIFE IS IN DANGER



IN CASE OF EMERGENCY CALL 0800 140 4624 DIAL 999 FIRST IF LIFE IS IN DANGER

### Friday Schedule

# TRENT 100

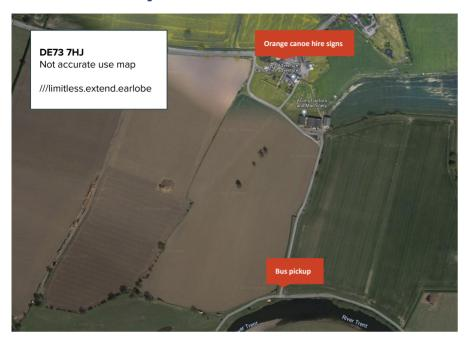
Location Name	Ref	Туре	Spectator Access	Ground Crew Access	Req Marshals	Nearest Postcode	What3Words	OS MAP SK	Notes	On Water (KM)	By Road Miles	By Road Time (mins)	First Paddler ETA	Last Paddler Time	Wait Time	Marshall Group
		Basecamp							Bus Assistance							н
Event Start	DAY1 START	Start Line	Excellent	Yes	6	ST18 OSR (Marshal Car Park)	///weeds.survey.nags (Marshal Pa ///region.swam.obtain (Start Line)	SJ 995 225	Marshalls Park at Cliford Arms	0	0	0	8:00	10:00	2:00	A,F,G,B, E
The Wolseley Arms	EAP 1	EAP and Supporter Viewing	Excellent	Yes	No	ST17 0XS	///asterisk.cuter.scarcely	SK 020 203	The Worsley Arms car park backs onto the river.	4.84	2.5	6	8:34	10:52	2:18	
Low Arched Aqueduct	HAZARD	Hazard (Marshal in high water)	Prohibited	For EA Only	(	WS15 2HP	///jumped.zips.club	SK 039 195	Park by park area on estate, through grey metal pedestrian gate, follow patch to canal turn left and then path to river.	7.32	4.3	9	8:51	11:19	2:28	
CP 1 - FOOTBRIDGE	CP1 & EAP2	Checkpoint & EAP	None	Yes	2	WS15 4BA	///visions.angel.songbird	SK 078 165	Park on Church Lane taking care not to obstruct drives. Follow walking route map.	12.57	7.9	15	9:28	12:17	2:49	Ĺ
Almost Quarter Way Bridge	EAP 3	EAP	Prohibited	For EA Only	No	WS15 4EB	///bead.loafing.eventful	SK 091 167	Access from pull in south of river on B5014	14	9.2	20	9:38	12:32	2:54	
CP 2 - Yoxall Bridge	CP2 & EAP4	Checkpoint & EAP	ок	Yes	2	DE13 8NJ	///formless.elephant.matchbox	SK 131 177	Parking at corner of Yoxal road in front of gate leading to bridge. Need trolly for water / supplies (200 mtr)	19.3	12.6	23	10:16	13:30	3:14	D, H
CP3 - Alrewas Weir	CP3 & EAP5	Hazard and supporter Viewing	Good	Yes	6	5 DE13 7BT	///tables.layover.upsetting (checkpoi ///reform.automatic.bordering (re-e	SK 173 156	Parking same place as EAP 5 access, walk over canal bridge, first left down mews, ignore foot path sign, head straight down gravel track, through gate in field at the end, continue following track through field as per map. Route in Red	26.5	14.6	28	11:07	14:49	3:42	A,B,E, F
Station Lane	EAP 6	EAP	Prohibited	For EA only	No	DE12 8NA	///outgrown.require.torso	SK 214 182		35.02	19.1	36	12:07	16:22	4:15	
Riverside Hotel	EAP 7	EAP	Excellent	Yes	No	DE14 3EP	///yard.script.bumpy	SK 226 209		38.63	20.9	37	12:32	17:01	4:29	
Stapenhill Gardens	EAP8	EAP	Excellent	Yes	No	DE15 9AP (Use Map as Pcode not accurate)	///both.shorts.souk	SK 253 225	Toilet Stop Only	43.01	22.9	44	13:03	17:49	4:46	
CP 4B Small Weir	CP4B & EAP9	Paddler Reference & Supporters	Good	Yes	4	DE14 1TL	///groups.flute.fills	SK 254 232	Portage Weir and Left Turn After Bridge - Park In Medowside Leisure Centre	43.8	23.4	46	13:09	17:57	4:48	G,J,C
Trent Lane - Newton Solney	EAP 10	EAP	Prohibited	For EA Only	No	DE15 OSF	///swift.dive.pitch	SK 279 259	Walk down dirt track to river	48.29	30.2	48	13:40	18:46	5:06	
EAP - Willington Bridge	EAP 11	EAP	Prohibited	For EA Only	No	DE65 6PD	///awards.adopts.blatantly	SK 296 278	Train Station	51.76	27.6	42	14:05	19:24	5:19	
CP 5 - Overnight Stop	CP5 & EAP12	Checkpoint	Excellent	Yes	4	DE73 7HJ	///limitless.extend.earlobe	SK 333 279	Trent Adventure, Ingleby Road, Stanton by Bridge, Derby (SAT NAV may take you through to wrong location - use this map.	57.35	35.1	51	14:44	20:25	5:41	H, A, I, B, D,

### **Saturday Schedule**


## TRENT 100

Location Name	Reference	Туре	Spectator Access	Ground Crew Access	Req Marshals	Nearest Postcode	What3Words	OS MAP SK	Notes	On Water (KM)	By Road Miles	By Road Time (mins)	First Paddler ETA	Last Paddler ETA	First Paddler ETA	Last Paddler ETA
Event Start (Day 2)	CP5 & EAP12	Start Line (As per CP5)	Excellent	Yes	6	DE73 7HJ	///limitless.extend.earlobe	SK 333 279	Trent Adventure, Ingleby Road, Stanton by Bridge, Derby (SAT NAV may take you through to wrong location - use this map.	57.35	0	0	0	0	8:00	9:30
Swarkstone Bridge	EAP 13	EAP	Good	Yes	No	DE73 7JA	///willing.grills.bleaching	SK 368 285	(NO VIEWING FROM BRIDGE)	63.62	1.3	3	44	68	8:44	10:38
Priest House	EAP 14		Prohibited	No	No	DE74 2RR	///below.needed.bookshop	SK 416 273	Keep river left due to large rock on river right. Small Class II rapid. Visible in low, submerged in high	69.65	8	16	87	134	9:26	11:44
Shardlow Marina Bridge	EAP 15	EAP	Prohibited	Yes	No	DE72 2HJ	///fidelity.parkway.download	SK 446 299	London Road, Agreement from Sandy to be able to park and walk across to bridge.	75.9	7.2	17	131	202	10:10	12:52
CP6 - Sawley Marina	CP6 & EAP16	Checkpoint	Good	Yes	6	NG10 3AE	///windy.companies.hunter	SK 470 309	Toilets and Café Available for Paddlers and Marshals, Park in Sawley Marina (free use of slipway arranged to TRENT100 Paddlers) All agreed with Malcolm Fox	79.2	9.3	21	154	238	10:34	13:28
CP 7 - Trent Lock & Steam Boat Inn	CP7 & EAP17	Checkpoint	Excellent	Yes	2	NG10 2FY	///rally.orange.each	SK 489 311	Trent Lock and Steamboat Inns - Great place for a cuppa, Marshal from pontoon - if no space then riverbank.	81.23	12.4	28	169	261	10:48	13:50
Cranfleet Canal Lock Gate	EAP18	EAP	Prohibited	For EA Only	2	NG10 2FQ	///insert.member.mass	SK 501 315	Postcode is nearest but 1km away, go past Springlakes Watersports, then take first right (past locked gate sign). Car parked locked, but lock is manned and they have said they will let us in, we spoke to Vaughn	82.56	16.1	29	178	275	10:57	14:05
CHECKPOINT 8 - Beeston Weir	CP8 & EAP19	Checkpoint	ок	Yes	6	NG9 1NR	///curiosity.skill.chins	SK 535 353	Limited Riverside Parking for Cars then walk down to the lock	89.77	19	35	229	354	11:48	15:23
Lenton Lane	EAP20	EAP	Prohibited	For EA Only	No	NG7 2SA	///press.spins.claps	SK 557 363	Riverside Sports Complex	92.72	20.4	32	250	386	12:09	15:55
TRENT100 FINISH LINE	CP9 & EAP21	Finish and Checkpoint	Excellent	Yes	4	NG4 2DW	///haven.crisp.amuse ///that.chains.prep (Supporters Car Parking)	SK 608 388	Supporters park in West lake car park off racecourse lane. Follow road on foot to Colwick Marina.	100	22	40	301	465	13:01	17:15

### Basecamp Trent Adventure



**CP1** Armitige Footbridge



Startline Shugborough Hall



CP2 Yoxall Bridge



### CP3 Alrewas Weir



**CP4B** Small Weir - Burton Leisure Centre



EAP8 Stapenhill Gardens



**CP6** Sawley Marina



#### CP7 Trent Lock



### Hazzard Cranfleet Lock NO SUPPORTER ACCESS



### **CP8** Beeston Weir



### Finish Line Colwick Marina

